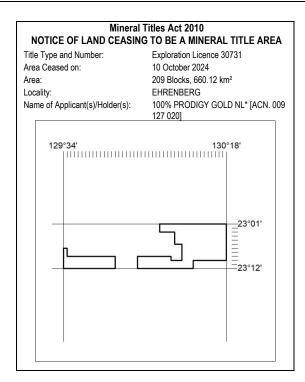


DEPARTMENT OF MINING AND ENERGY

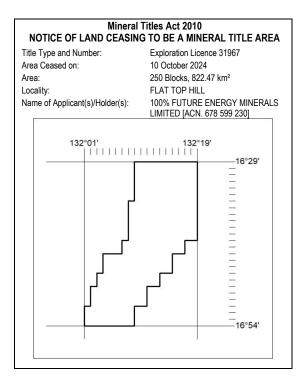
MN123/24

DARWIN


11 October 2024




350/24







352/24



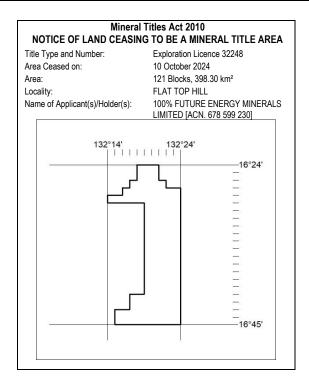


DEPARTMENT OF MINING AND ENERGY

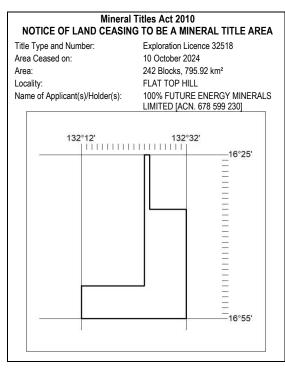
MN123/24

DARWIN


11 October 2024




354/24







356/27



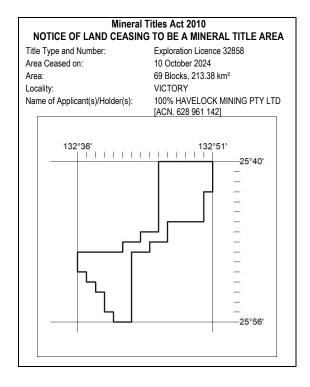


DEPARTMENT OF MINING AND ENERGY

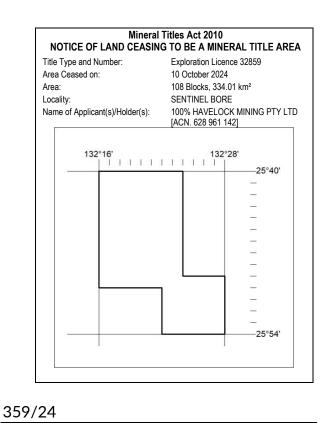
MN123/24

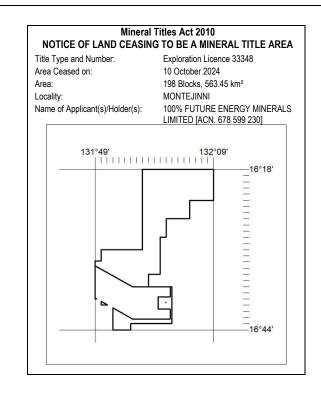
DARWIN

11 October 2024

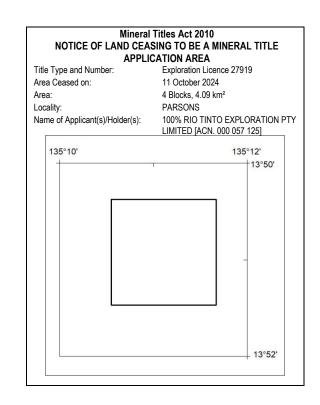


358/24





360/24





DEPARTMENT OF MINING AND ENERGY

MN123/24

DARWIN

11 October 2024

| Mineral Titles Act 2010 | |
|--|----------------------------------|
| NOTICE OF LAND CEASING TO BE A MINERAL TITLE | |
| APPLICATION AREA | |
| Title Type and Number: | Exploration Licence 27920 |
| Area Ceased on: | 11 October 2024 |
| Area: | 36 Blocks, 98.83 km ² |
| Locality: | PARSONS |
| Name of Applicant(s)/Holder(s): | 100% RIO TINTO EXPLORATION PTY |
| 8 | LIMITED [ACN. 000 057 125] |
| | |
| 135°05' | 135°15' |
| | |
| | |
| | |
| 2 | 13°50' |
| | _ |
| | |
| | |
| | |
| | |
| | |
| | |
| | 13°56' |
| | |
| | |
| | |
| | |
| | |

